

# Sammamish-Juanita 115 kV Project Advisory Group Meeting #3B







## **Chapter 1: Response to information requests**

## **Chapter 2: GeoRoute Model**

- Tonight's goals
- Review model examples
- Check-in on weighting
- Run model and discuss route options

## **Chapter 3: Next steps**

- Preparing for Dec. 14 open house
- Next meeting





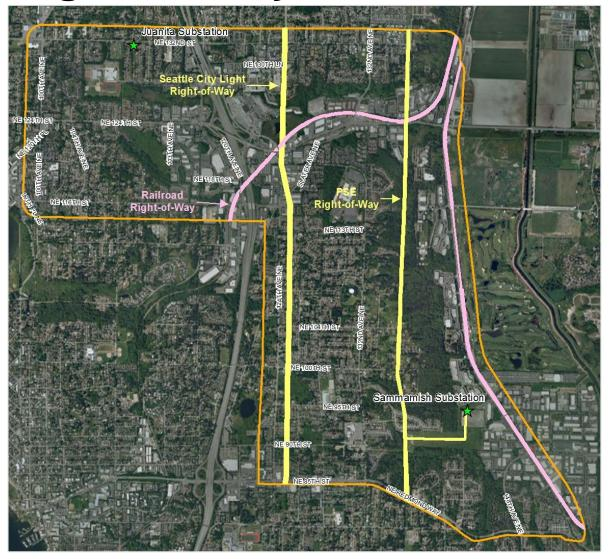
# Information requested at Meeting #3A

- Sharing public comments with the advisory group
- Update on railroad corridor rights





# **Existing Rights of Way**

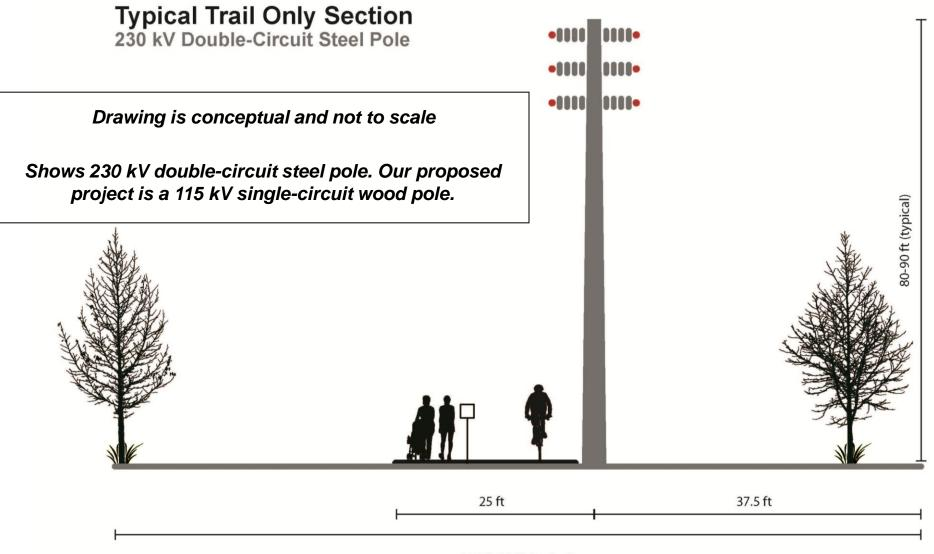




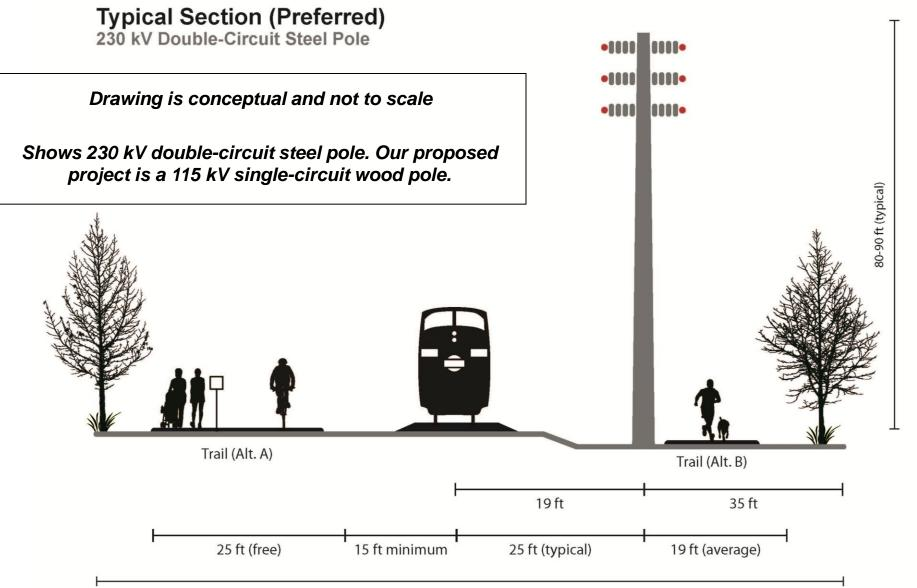
#### Rail Corridor Easement

- Port of Seattle granted easement to PSE in 2010
- Within the former BNSF Woodinville to Kennydale corridor
  - Easement refers to the corridor as the "South Rail Line"
- Covers existing and future facilities
- Allows for electric distribution, electric transmission and natural gas facilities
- Generally 100 feet in width with some variations











## Easement is subject to:

- Trail use agreement between King County and BNSF
- All other pre-existing rights, including a Public Multipurpose Easement between the Port and King County

## Easement addresses issues involving:

- Railbanking
- Rails to Trails
- Potential Freight Rail Reactivation

## Third-party improvements:

- Must be compatible with PSE's easement rights and facilities
- Must be communicated to PSE in advance of a third party constructing any improvements





## Chapter 1: Response to information requests

## **Chapter 2: GeoRoute Model**

- Tonight's goals
- Review model examples
- Check-in on weighting
- Run model and discuss route options

## **Chapter 3: Next steps**

- Preparing for Dec. 14 open house
- Next meeting

## Chapter 2: GeoRoute Model

# Tonight's goals

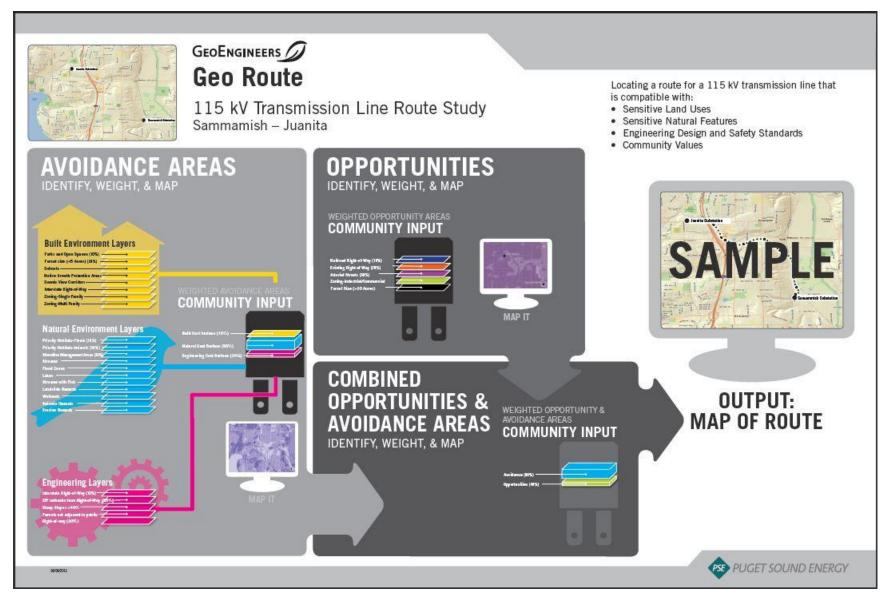
 Use GeoRoute model to develop conceptual route alternatives

 Identify at least three conceptual route alternatives to present at the Dec. 14 open house

 Discuss comments and/or concerns about each alternative

## Chapter 2: GeoRoute Model

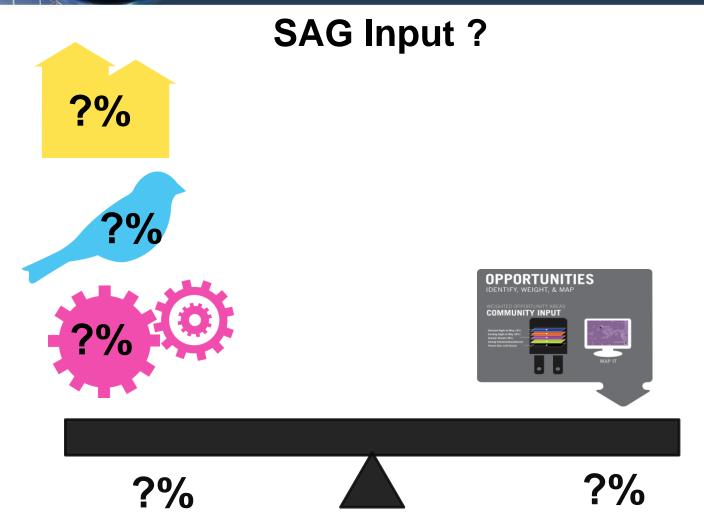






# Chapter 2: GeoRoute Model











## Chapter 1: Response to information requests

## **Chapter 2: GeoRoute Model**

- Tonight's goals
- Review model examples
- Check-in on weighting
- Run model and discuss route options

## **Chapter 3: Next steps**

- Preparing for Dec. 14 open house
- Next meeting

# Chapter 3: Next Steps



## Preparing for Dec. 14 open house

- Check-in on tonight's goals:
  - Which conceptual alternatives does the advisory group want to carry forward?
  - What comments or concerns have been identified for each alternative?

- Next steps for PSE
  - "Red flag" review of conceptual route alternatives
  - Inviting the community to attend the open house

# Chapter 3: Next Steps



# Dec. 14 open house details

- Logistics:
  - Dec. 14 from 5:30 p.m. to 7:30 p.m.
  - Lake Washington Institute of Technology, West Building Room 401
- PSE staff will be available to answer questions about the project work to date
- Advisory group members are encouraged to attend to hear from the community and answer questions one-on-one

# Chapter 3: Next Steps



# January advisory group meeting

- Thursday, Jan. 26
  - 5:30 p.m. to 8:00 p.m. at the Baymont Inn and Suites in Kirkland

 During the meeting, we'll apply community feedback and continue working on routing





# Public comment from audience





#### **Questions?**

Sammamish-Juanita Project Contacts:

**Barry Lombard** 

**Project Manager** 

barry.lombard@pse.com

425-456-2230

Jason Van Nort

Government and Community Relations Manager

jason.vannort@pse.com

425-462-3820





# **Thank You!**