

Sammamish-Juanita 115 kV Project Advisory Group Meeting #6







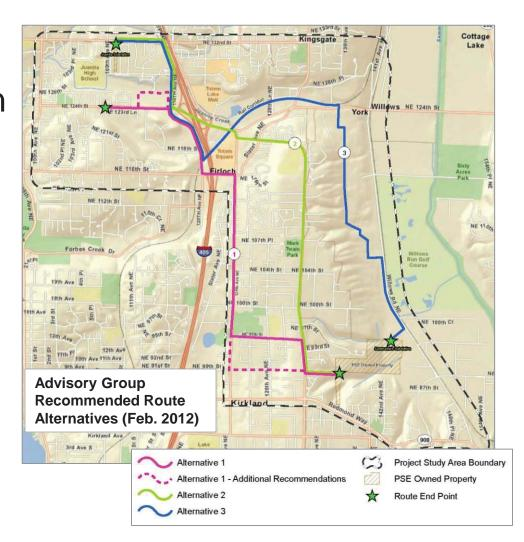
Chapter 1: Review results of alternatives feasibility study

Chapter 2: Next steps



Background

- How we got here
- Where we left things in February
- What we've been hearing





Route Feasibility Study

- List of considerations looked at:
 - Seattle City Light (SCL) lines
 - Wetlands and other protected areas
 - Constructability
 - Easements and access
 - Unanticipated factors
 - Property restrictions



Route Feasibility Study

- What has PSE done
 - Team field trips
 - Code research
 - Engineering investigations
 - Records research
 - Initial survey work
 - Environmental research
 - Meetings or communication with:
 - SCL
 - Aerojet
 - WSDOT
 - Metro
 - City of Redmond
 - City of Kirkland
 - Neighborhood meetings
 - Other property owners



General Results

 Siting a new transmission line in a urban area is challenging

Challenges include:

- SCL crossing
- Interstate 405 (I-405) crossing
- Environmental impacts
- Property restrictions



Results – Alternative 1

- NE 124th Street
- NE 90th Street vs NE 95th Street

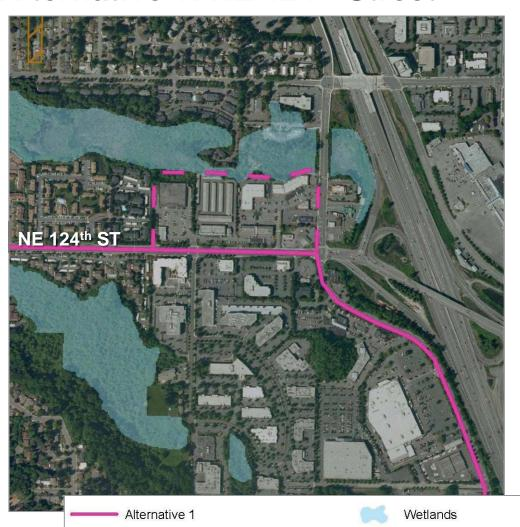




PSE Owned Property



Alternative 1: NE 124th Street



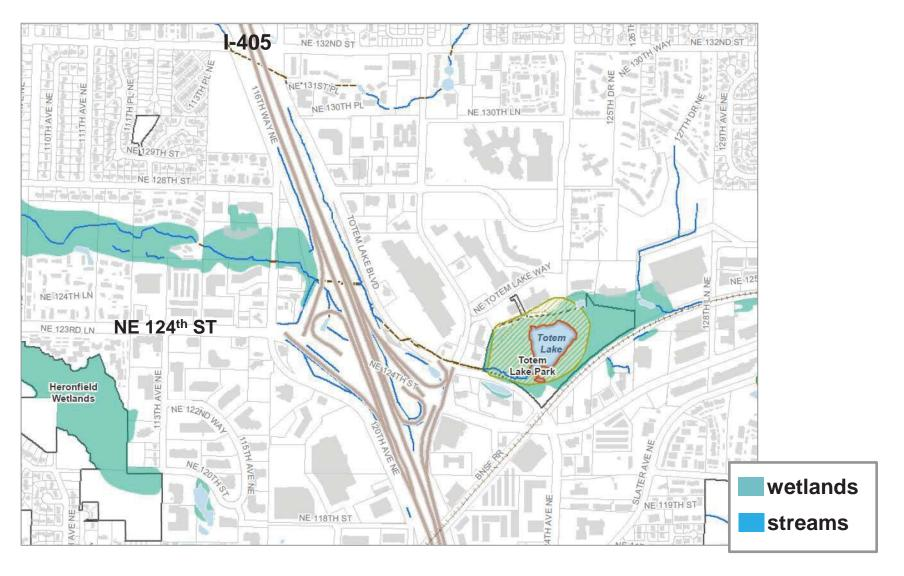
Alternative 1 Modifications Evaluated

Challenges

- Impacts to wetlands
- Access



Alternative 1: NE 124th Street







Alternative 1: NE 90th Street vs NE 95th Street

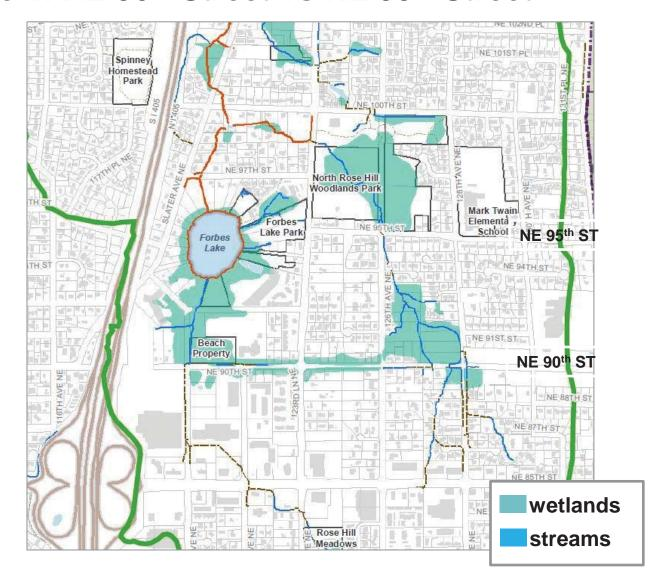


Challenges

- Crossing SCL lines
- Have to doublecircuit lines on NE 90th Street
- Tree removal, maintenance and risks issues on NE 90th Street
- Impacts to wetlands



Alternative 1: NE 90th Street vs NE 95th Street





Alternative 1: NE 90th Street and Double-Circuit 115 kV Lines

Examples of double-circuit 115 kV lines



Side-by-side configuration



Vertical configuration



Result – Alternative 1

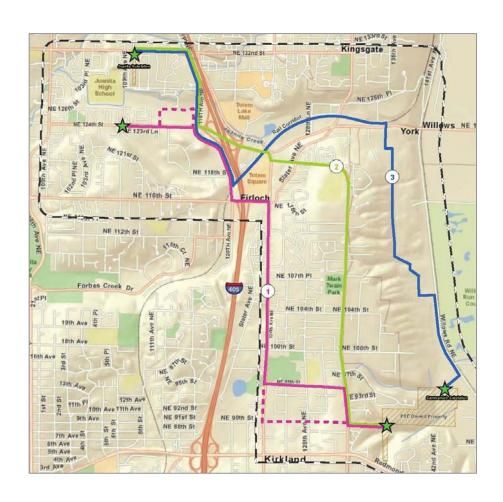




Results – Alternative 2

Challenges

- Crossing SCL lines
- Crossing I-405







Alternative 2 – Challenges



- Crossing SCL lines
- Crossing I-405



Alternative 2 - Modified





Results – Alternative 3

Challenges

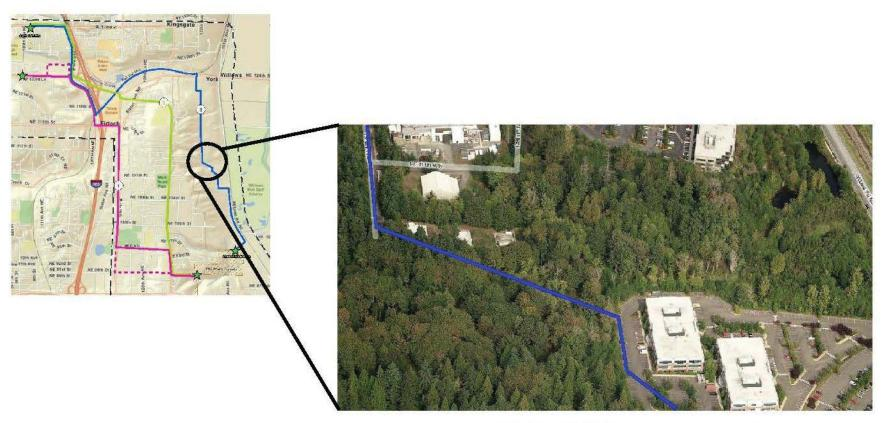
- Building setbacks and restrictions
- Transfer of Development Rights (TDR) easements
- Native Growth Protection Easements (NGPE)
- Critical areas
- Tree removal
- Other issues







Alternative 3 – Challenges

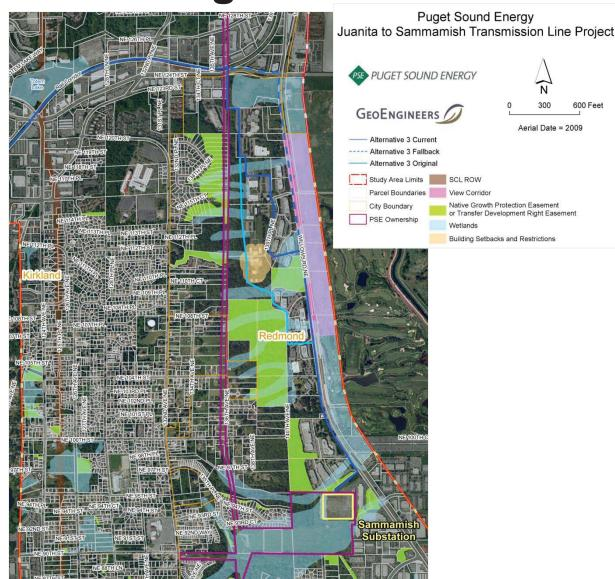


Original SAG Recommended Route



600 Feet

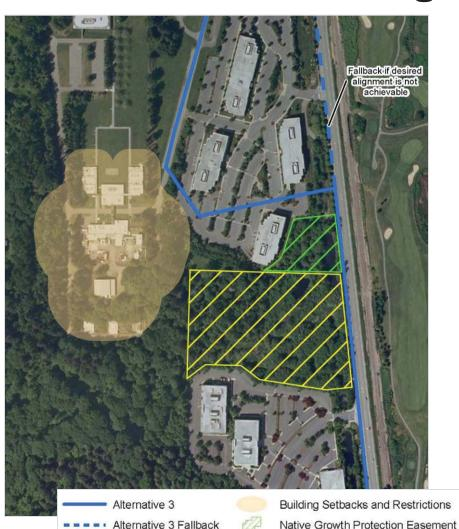
Alternative 3 – Challenges







Alternative 3 – Challenges

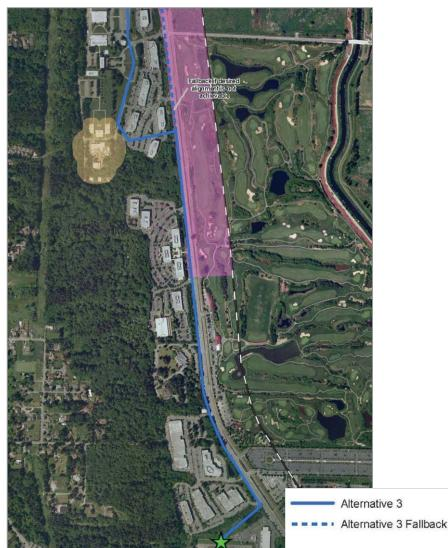


Transfer Development Rights Easement

- Building setbacks and restrictions
- NGPEs
- TDRs
- Tree removal



Alternative 3 – Challenges



- Building setbacks and restrictions
- NGPEs
- TDRs
- Tree removal

Building Setbacks and Restrictions

Native Growth Protection Easement

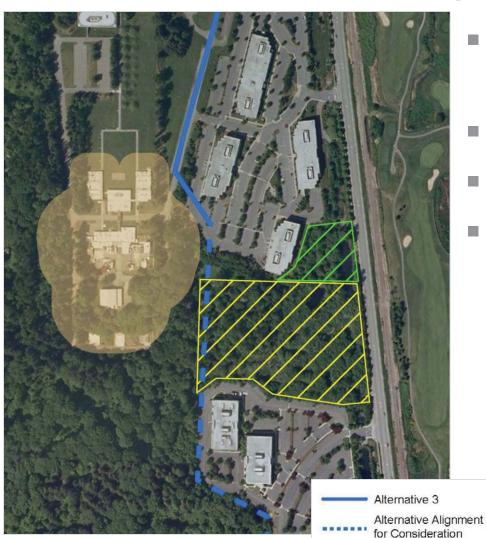
Transfer Development Rights Easement

>

Chapter 1: Alternatives Review



Alternative 3 – Challenges



- Building setbacks and restrictions
- NGPEs
- TDRs
- Tree removal



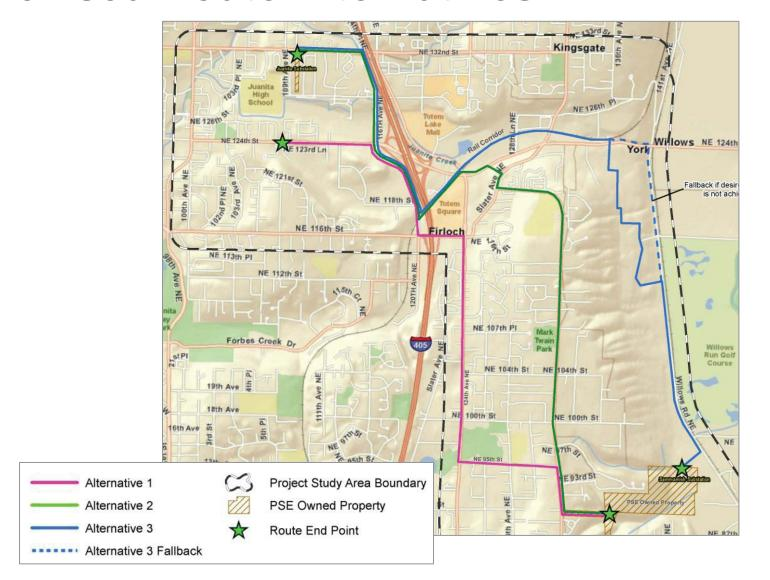


Alternative 3 - Modified





Revised Route Alternatives







Chapter 1: Review results of alternatives feasibility study

Chapter 2: Next steps



Identifying a Preferred Route

- Preferred route advisory group meeting
 - Timing
 - Decision process
 - Meeting recommendations
 - Other notification methods





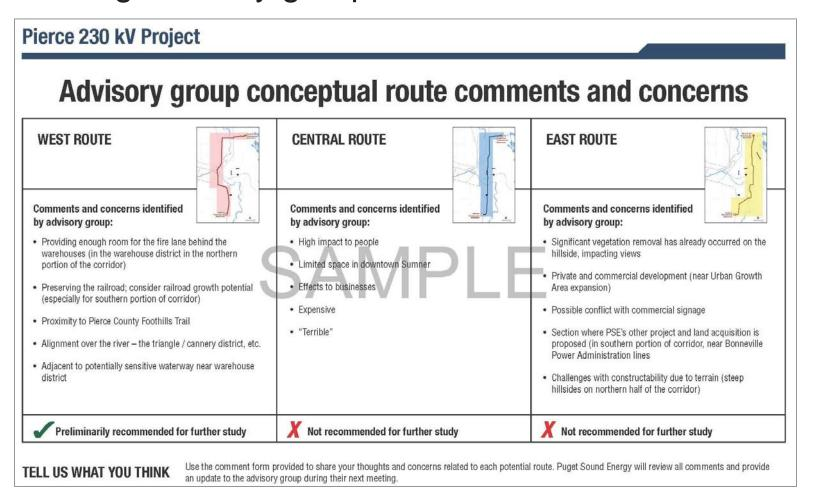
Preparing for Community Meetings

- Late June community meetings
 - Conveying advisory group feedback on the alternatives
 - Meeting recommendations



Preparing for Community Meetings

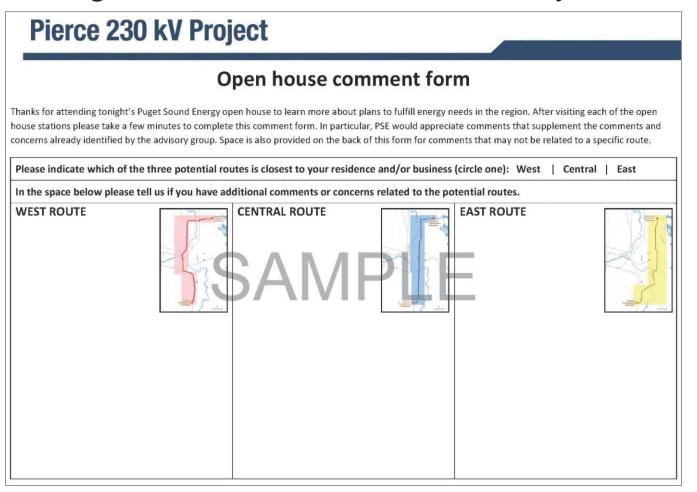
Sharing advisory group feedback on the alternatives





Preparing for Community Meetings

Gathering feedback from the community





Next Steps

- June community meetings
- July advisory group meeting(s)





Public comment from audience





Questions?

Sammamish-Juanita Project Contacts:

Barry Lombard

Project Manager

barry.lombard@pse.com

425-456-2230

Jason Van Nort

Government and Community Relations Manager

jason.vannort@pse.com

425-462-3820





Thank You!